

Figure 3: Proposed amendment to LZN-011 and LZN-012

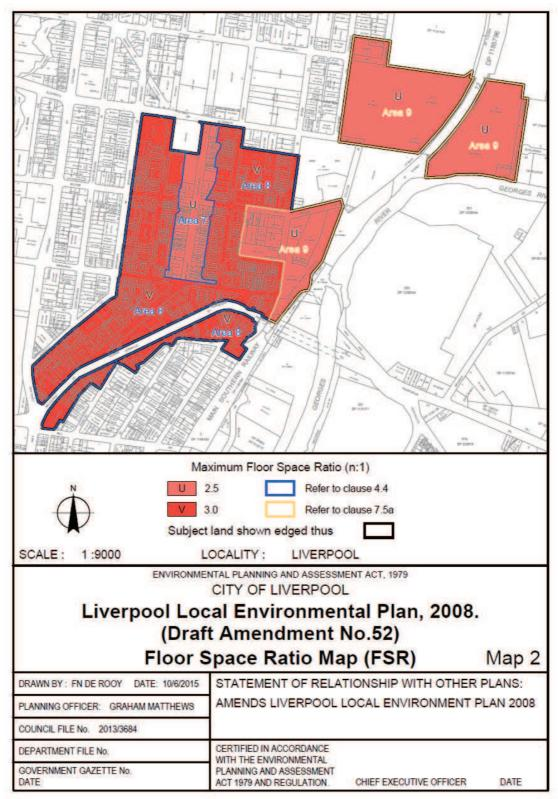


Figure 4: Proposed amendment to FSR-011, FSR-012 and FSR-014

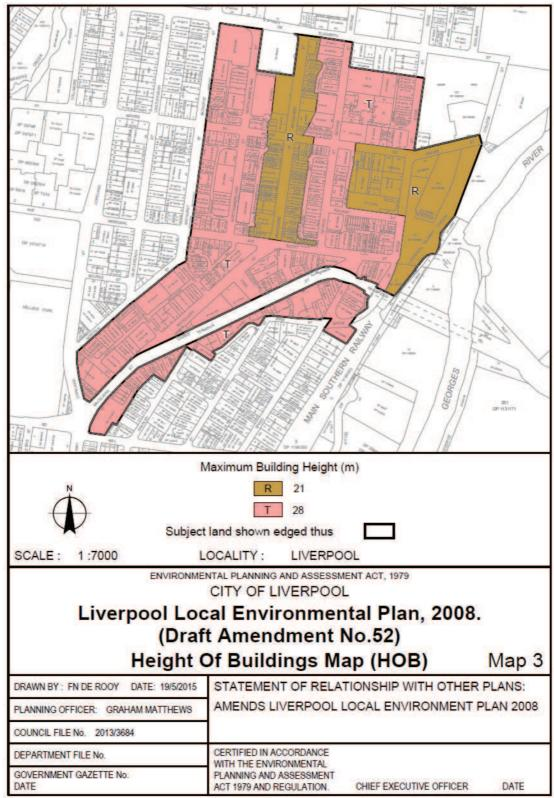


Figure 5: Proposed amendment to HOB-011 and HOB-012

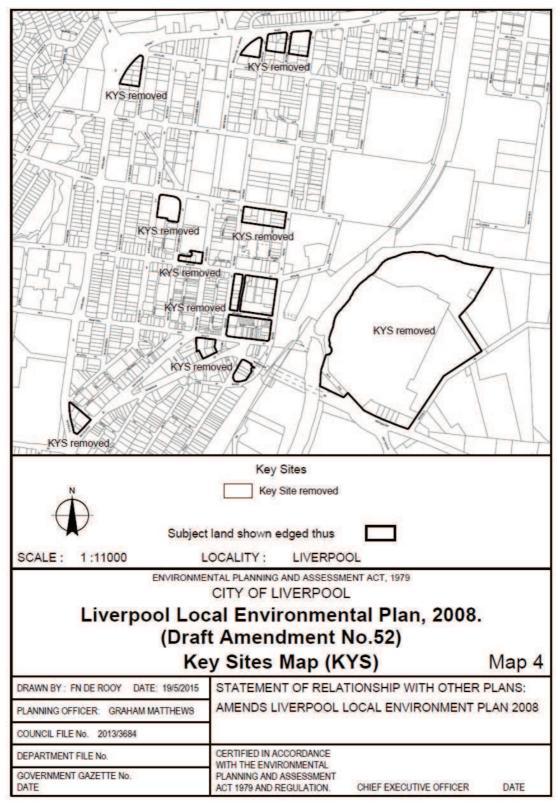


Figure 6: Proposed amendment to KYS-011, KYS-012 and KYS-013

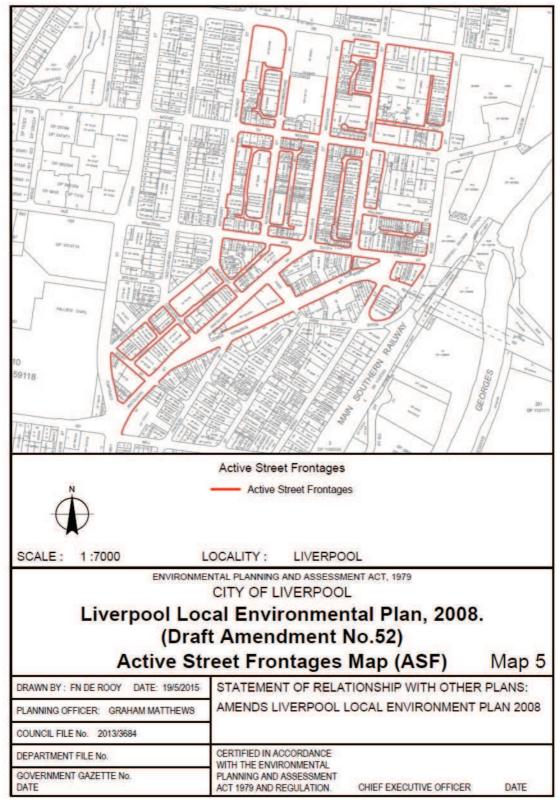


Figure 7: Proposed Active Street Frontage Maps ASF-012 and ASF-013

Part 5- Community Consultation

Community consultation is to be consistent with Clause 57 of the Environmental Planning and Assessment Act 1979. The scope of public consultation required would be detailed in the in the Gateway determination.

Part 6-Project Timeline

Section 2.6 of *NSW* – *A Guide to preparing planning proposals (2012)* requires that all Planning Proposals include a proposed timeframe for delivery of the Planning Proposal. Pending any time limit that would be provided by the Gateway Determination, the draft project timetable is presented below:

29 April 2015	First Report to Council
18 June 2015	Revised Planning Proposal sent to NSW P&E requesting Gateway Determination
6 July 2015	Agency Consultation to commence*
27 July 2015	Agency Consultation to conclude*
29 July 2015	Community Consultation to commence*
27 August 2015	Community Consultation to conclude*
28 October 2015	Second Council Report*

*Pending the issuing of a Gateway determination

Appendix 1 Under separate cover Appendix 2 Under Separate Cover